
(i) Sparkford Tithe Map (1839)

Source: Reproduced by kind permission of the South West Heritage Trust

Reference: SHC D/D/Rt/M/75



Tithe map dated 1839. Red letters C and D added to show the application route.



Close up showing the signed certification




Close up showing apportionment numbers 170, 171, 172 and 186. Red letters C, C3 and D added to show the application route. Red letter D1 has been added to highlight the point where the linear feature on the tithe map, discussed in the report, meets Sparkford High Street.

(ii) Sparkford Tithe Apportionment (1838)

Source: Reproduced by kind permission of the South West Heritage Trust

Reference: SHC D/D/Rt/A/75



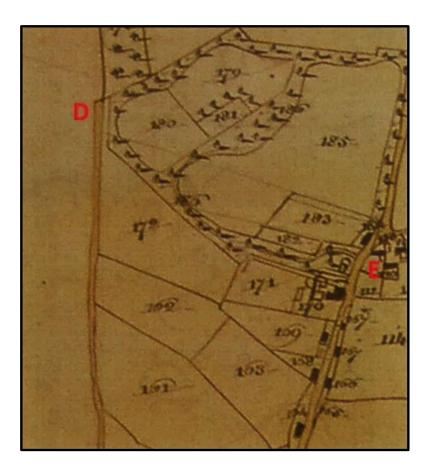
Apportionment entries for plots 170, 171, 172

| Numbers referring to the Plan. | NAME AND DESCRIPTION of LANDS AND PREMISES. | STAIR of CULTIVATION. | In STATUTE MEASURE. | apport apon the sever Payable to |
|---|---|-----------------------|---------------------|--|
| 30 | A Garberr | Seable | A. R. P. | £ |
| 27 | Beneshames Mas | Mareno Crokarki Ve | 4 1. 27 | 41 |
| 146 | Sparkford Hill | Mood to | 7.2.36 | 31 200 |
| 179 | Hogher Baswells U Garber | Marke Ce. | 3.2.2 | 9 |
| 186 | Plantalions | 1100 % | 25 . 3 . 21 | |

Apportionment entry for plot 186, outlined in red.

(iii) Sparkford Tithe Map (1839) extract

Source: National Archives Reference: IR 30/30/381



Red letters D and E added by the applicant to show the application route. These roughly correspond with points C and D on Appendix 1.